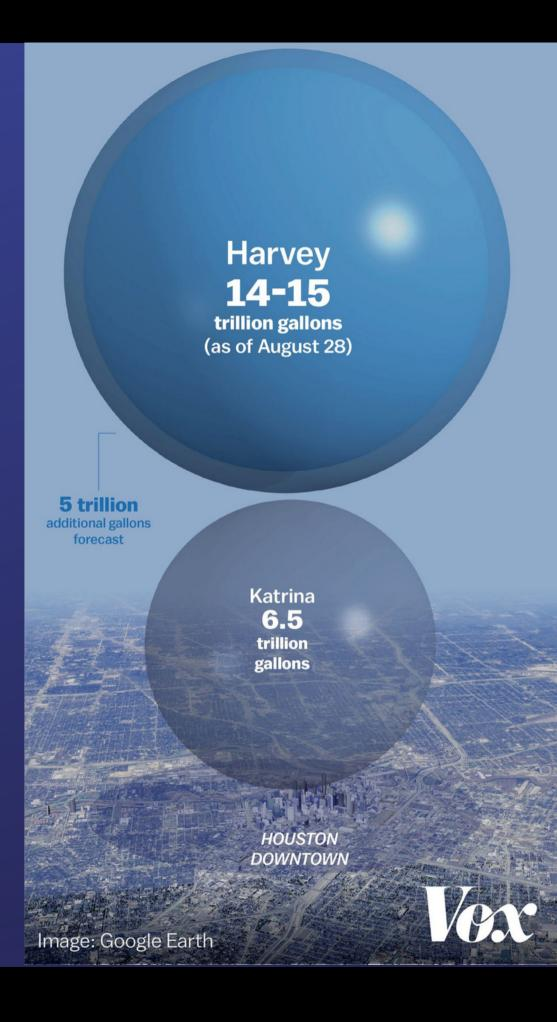




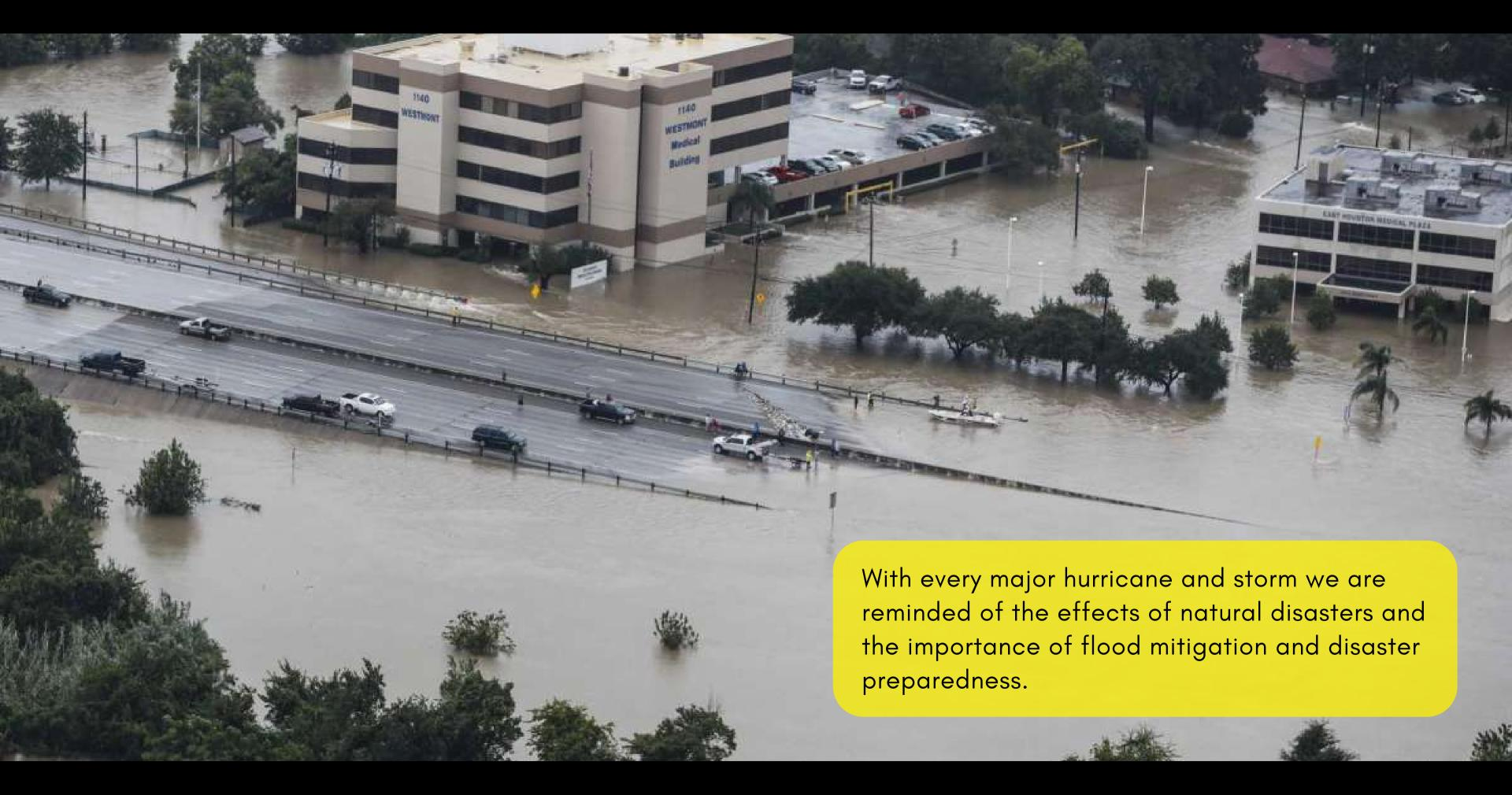


As well Hurricanes and Tropical Storms generate major floods to Houston and disproportionately expose communities to environmental hazards associated with inundation.

The environmental injustices of flooding were galvanized during Hurricane Harvey, and many of us experienced it first hand, according to NOAA's preliminary data Hurricane Harvey dumped more than 51 inches of rain in Harris county, flooded hundreds of thousands of homes, apartment units and businesses and killed upwards of 80 people in the state.







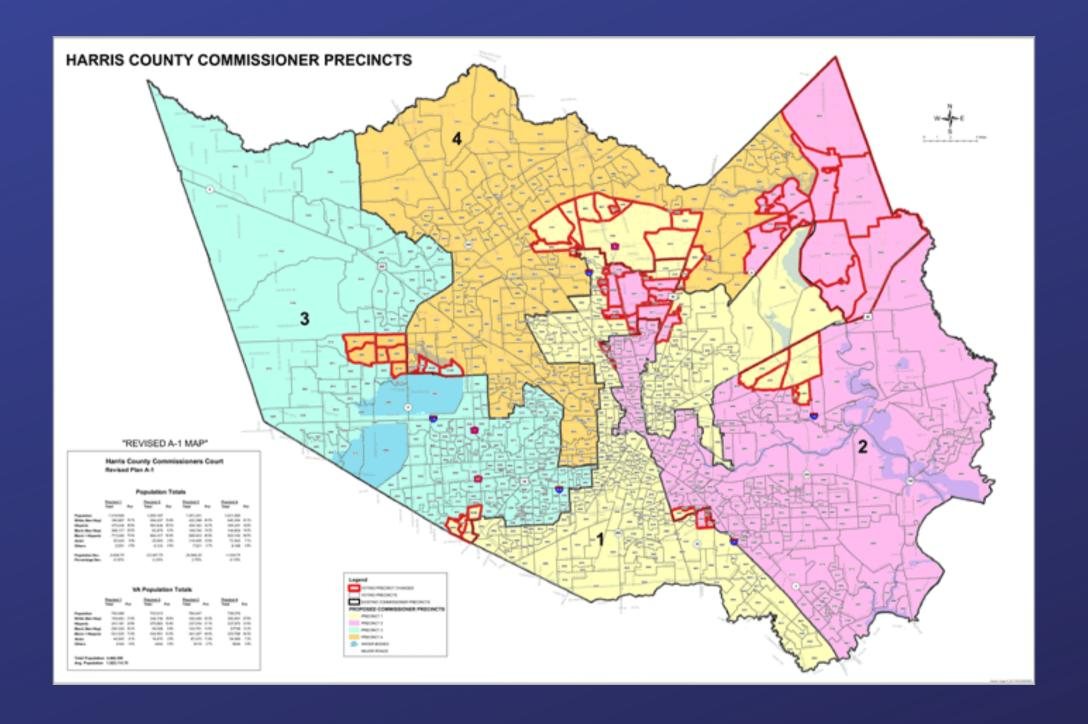
To prepare and address flooding impacts in our communities, it is vital to know the precise location of affected neighborhoods and their respective representatives.



While Furr High School stands in zip code 77013, it serves students from various zip codes and neighborhoods, which is why we included a link to the City Of Houston Zip Code Reference guide for students to access resources accordingly.

Knowing your location is vital when documenting and reporting man-made disasters, crashes, or flooding events.

Harris County is the third-most populous county in the United States, with 34 incorporated cities, including Houston, and broken into 4 precincts, which often becomes a challenge for residents when identifying jurisdictional boundaries.



QUESTIONS